Wednesday, May 31

775-673-8100



NOAA



Mammatus clouds over our office yesterday afternoon. Storms to return today.



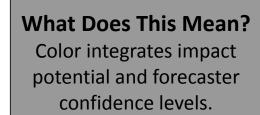
- Showers and Storms Today: Scattered thunderstorms expected this afternoon (30-50% chance), but less numerous. Saturated grounds and high flows will maintain isolated flash flooding concerns, but limiting factor will be reduced thunderstorm coverage today and beyond.
- Snowmelt River Flooding: Cooler temperatures have reduced snowmelt rates areawide, but the East Fork/Mainstem Walker River will continue to see moderate flooding. The Carson River system continues to see minor impacts mainly in agriculture and open space areas. Keep a close eye on Humboldt River this week with rises working their way down towards Winnemucca and Imlay.
- Remainder of the Week: Storm chances wane each day this week, lowest Friday into the weekend. Longer range outlooks favor increased chances for showers and thunderstorms again early next week.

Important Changes:

- No major changes.

Weather Risk Outlook: When Should I Freakout?

	Wed ^{5/31}	Thu 6/1	Fri ^{6/2}	Sat ^{6/3}	Sun ^{6/4}	Mon ^{6/5}	Tue 6/6	W2 ^{6/7-6/13}
Wind	Gusty and erratic winds during periods of showers and thunderstorms. Otherwise, typical PM breezes with gusts 15-25 mph.							Nothing on the horizon outside of t-storm gusts.
Flooding	Prolonged flooding on the Walker River. Daily afternoon storms may aggravate flooding.							Higher flows persist.
Thunder	Scattered storms (30-50% chance).	Storm chances decrease to about 20-40%. Strong storms possible NW/W-Cent NV	A break in activity with only a 5-15% chance. Gradual increase in thunderstorm coverage each day.				Can't rule out isolated to scattered storms each day.	
Fire Weather	Fuel moistures still very high in green-up stage, no major concerns.							Low concern.
Unusual Temps	Near average temperatures, warming up to a few degrees above average for the weekend. Watch out for 15-25 degree temperature drops in rain-cooled air.							Equal chances for above/below normal temps.



No worries





Moderate freakoutness





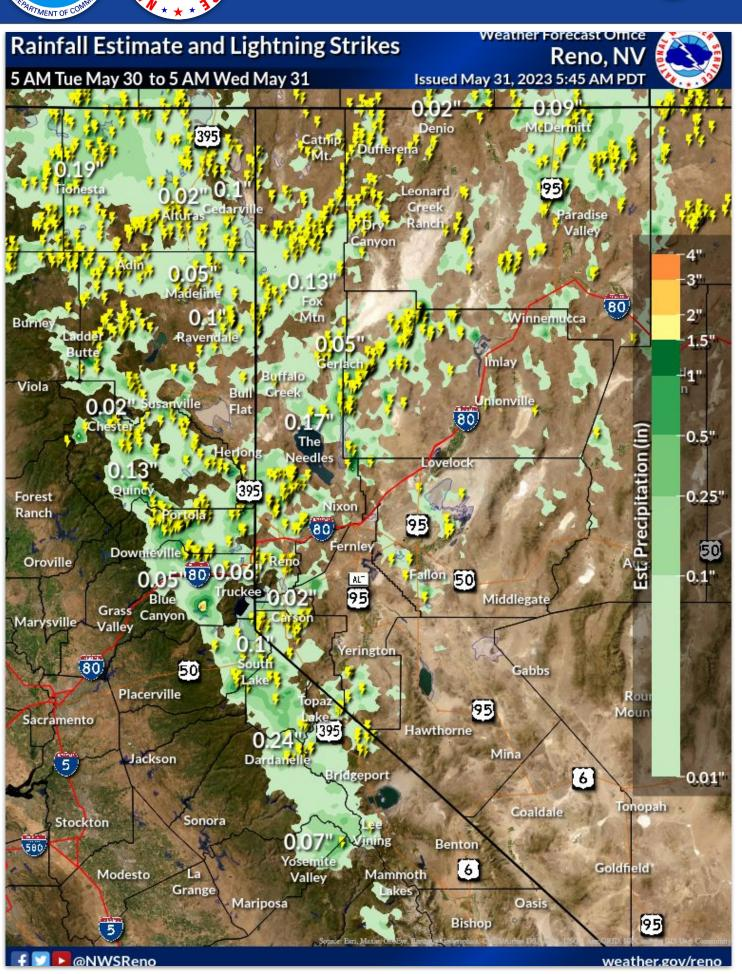


Really bad





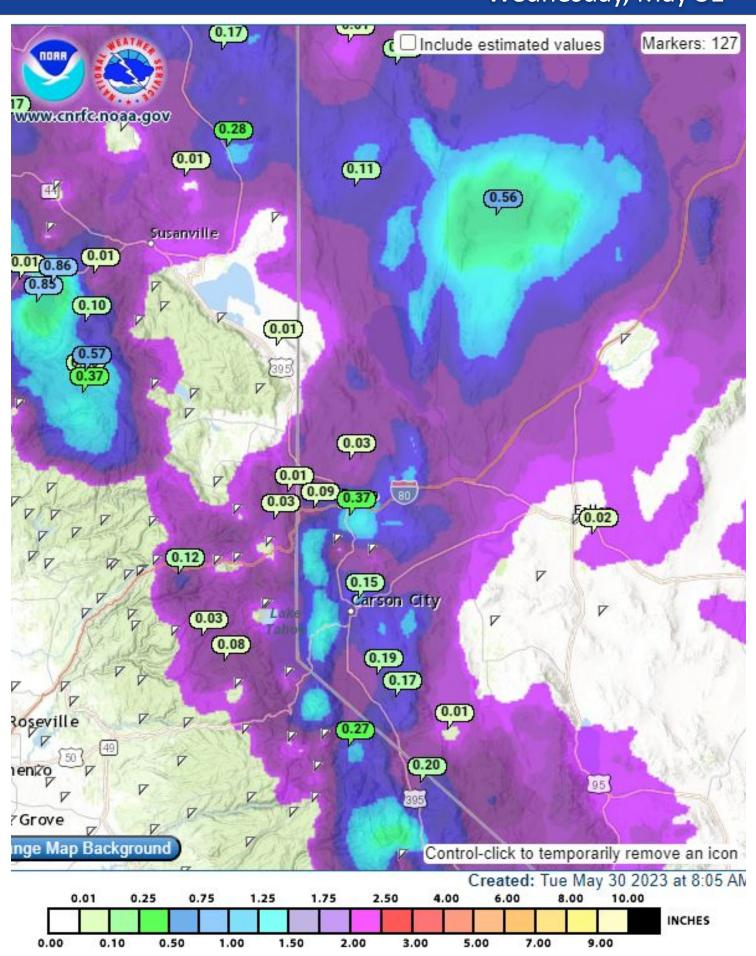
Rainfall and Lightning Tuesday



The rainfall totals on the left are estimates, while the ones on the right are gauge observations in the last 24 hours.

Prolific lightning!
Thankfully, fuels are still in green-up across much of the region so lightning starts are not a significant issue for now.

Please send in storm reports including observed flooding or any damage from storms.

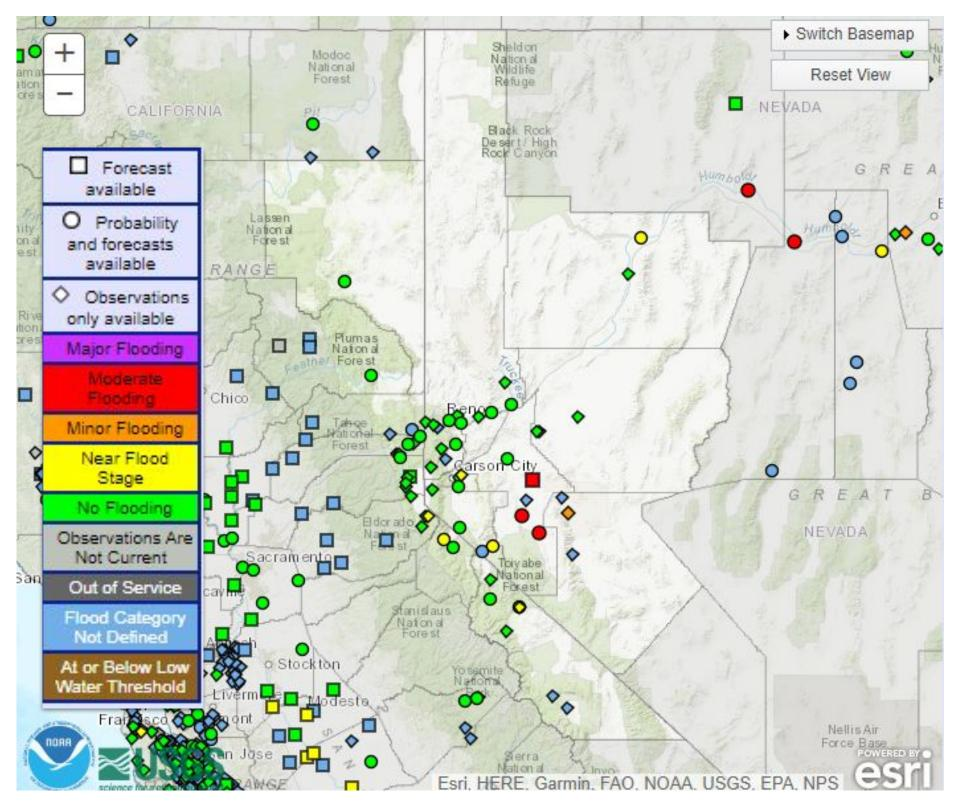


Switch Basemap

Reset View



River and Stream Flows Summary



Redding ADE RANGE Keep a close eye on the **Humboldt Near Imlay by** Reno this upcoming weekend. The Walker River River system continues to be the most problematic, with moderate flooding still ongoing.

Modoc National

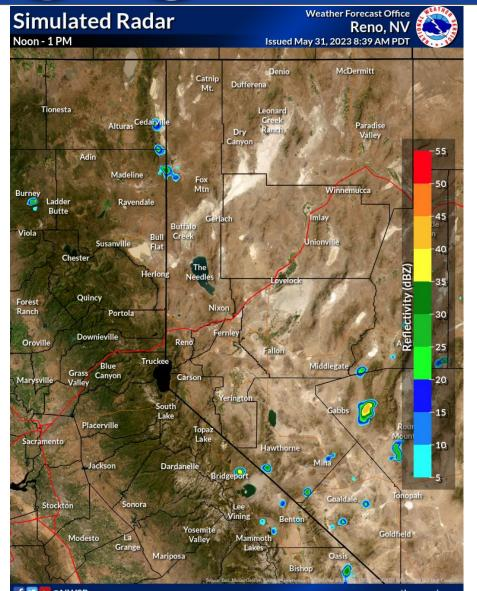
CALIFORNIA

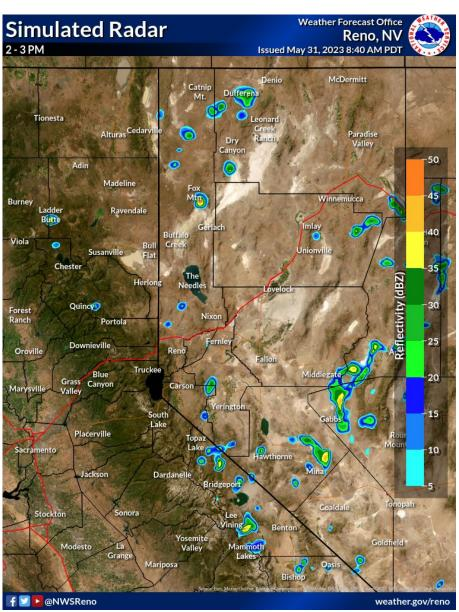
Current River Observations

Maximum forecast flood category through *?*. Specific forecasts, visit our river forecasts page.

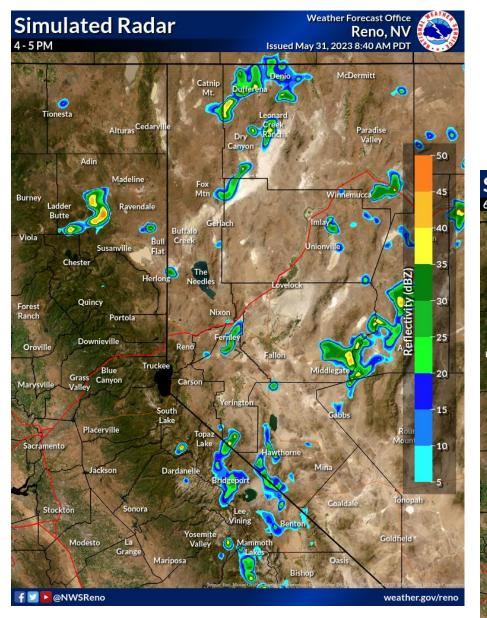


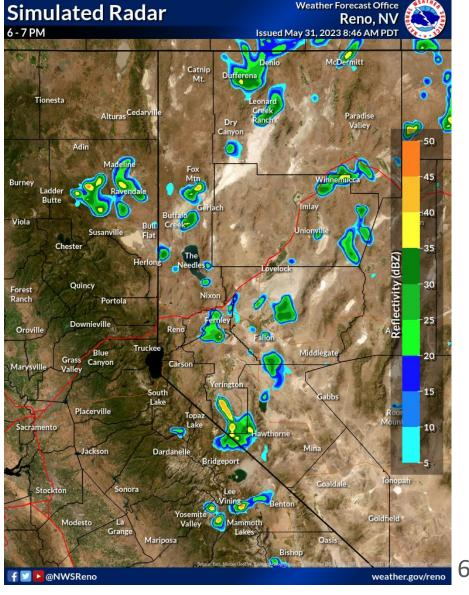
Shower and Thunderstorm Potential Today

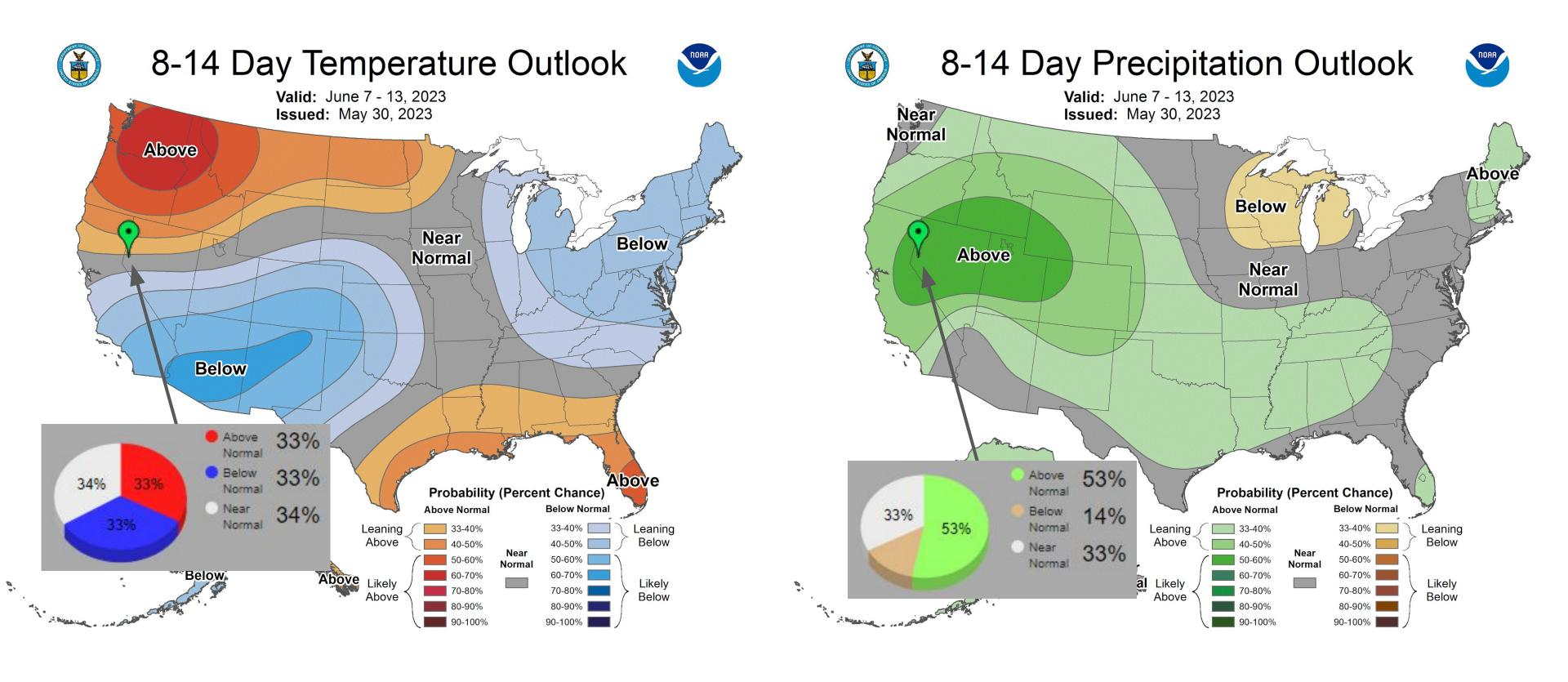




This high resolution simulation is indicating storms to be lesser in coverage and less numerous than previous days, however storms that form may still contain small hail, lightning, gusty outflow winds and even brief heavy rains. Keep your eyes to the skies if you are outdoors today!







Favoring near average temperatures with daily chance of showers/thunderstorms.